

### WELCOME TO OUR VIRTUAL PUBLIC MEETING!

October 27, 2022 | 5-6 pm



#### How to Participate

- Share your questions and comments using the Q&A box
- Let us know if you have any access needs
- If technical issues arise...
- Tell us more about you to help improve our outreach
- MentiMeter Share your input in realtime!





How did you hear about this virtual public meeting?

Scan the QR code, follow the link, or go to menti.com and enter the code 8675 1768

# How did you hear about this virtual public meeting?

			ntin		
-	n.	lor	AT IP	20	rοι

Facebook post			
Flyer			

Flyer

Mailer from the city.

Drastically improve access up and down Louis Thompson

#### Tonight's Agenda

- Welcome
- Project background and goals
- Project design updates
- Project timeline and next steps
- Stay connected
- Q&A



#### Project Background

- Louis Thompson Road is a crucial connection route for Sammamish
- Uncontrolled stormwater runoff impacts
  - Flooding
  - Erosion
  - Landslides
- Opportunities to improve safety for people walking and biking



#### **Project Goals**

- Improve existing stormwater system
  - Upgrade system to increase capacity and accommodate runoff
  - Replace ditches with pipes to reduce flooding erosion
  - Improve water quality
- Non-motorized improvements
  - Connect communities to Lake Sammamish
  - Sidewalks, bike lane, and shoulder widening



#### Community Input and City Council Direction

#### Community input

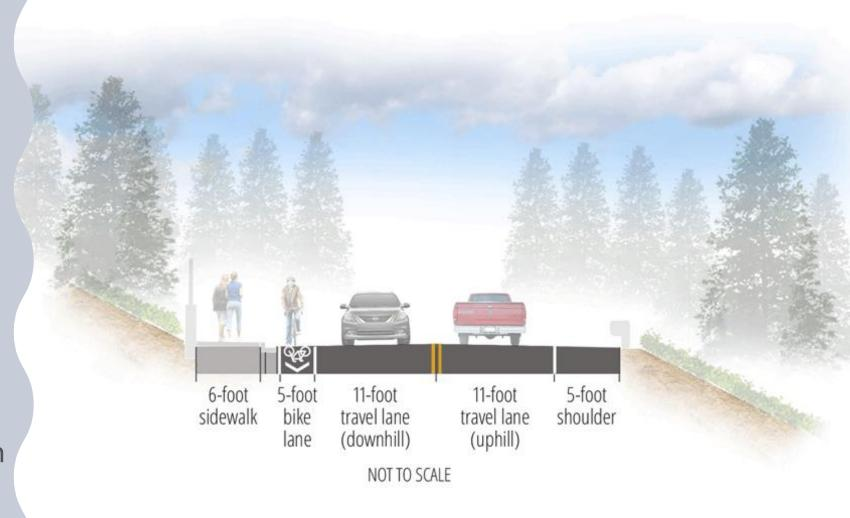
- Design alternatives survey: 110 responses
- Interactive map: 58 pins place
- May 2022 public meeting: 30+ attendees
- City Council direction
  - Council confirmed preferred design on September 20
  - Widen the shoulder on the south (uphill) side of the road
  - Increase the width of the striping on the south (uphill) side of the road



#### Selected Design Alternative

# Alternative 4 was selected to move forward into final design

- Upgrading stormwater systems
- Adding sidewalk and bike lane on the north (downhill) side of the road
- Minor widening on the south (uphill) side of the road to ensure a 5-foot shoulder





How will the new features on Louis Thompson Road make it easier for you to walk and bike?

Scan the QR code, follow the link, or go to menti.com and enter the code 8675 1768

## How will the new features on Louis Thompson Road make it easier for you to walk and bike?

Mentimeter

It will make it easier and safer for biking and walking


Dramatically improve access to east lake Sammamish bike path and make my bike commute much safer

I bike and it won't. The bike lane is on the wrong side. I can talk about this is more detail if you like.

Matches what is on Inglewood Hill Stormwater retrofit, without planter strip due to slopes. Very good! Easier access to Lake Sammamish trail.

The sidewalk will help me feel safe walking to the East Lake Sammamish Trail.

## Project Timeline and Next Steps



2022	Q1 _ Project kick-off
	Q2 — Public meeting 1 Preferred alternative selection
	Q3 _ Project scope defined
	Q4 Public meeting 2 (WE ARE HERE)
2023	Q1 _ 60 percent design
	Q2 Property and right-of-way coordination
	Q3 _ 90 percent design
	Q4 _ 100 percent design
2024	Q1 _ Public meeting 3
	Q2 _ Anticipated start of construction
	Q3 <sup>—</sup>
	Q4 _
2025	Q1 _
	Q2 _
	Q3 _ Anticipated end of construction

#### Stay Involved, Stay Connected

- Visit Connect.Sammamish.us/louis-thompson-tightline
  - Learn more about the project, design, and next steps
  - -Tell us more about you to
  - Sign up for project updates
- Have questions? Want more information?
  - -Jed Ireland, Senior Project Engineer

PHONE: (425) 295-0563

EMAIL: jireland@sammamish.us

### We want to hear from you - share your questions!

## Share your questions and comments using the Q&A box

What is the history of this project?


How is the project funded?

When will design be wrapped up?

When would construction happen?

How are properties impacted?







## Thanks for joining us!

Connect.Sammamish.us/louis-thompson-tightline

